Appendix A

Aberdeen Local Transport Strategy (2023-2030) - Main Issues Report

Executive Summary

The Aberdeen Local Transport Strategy (LTS) sets out the City's ambitions for the development of the transport network, traditionally over a five-year period.

Aberdeen's current LTS covers the time period from 2016 to 2021. Since it was developed, a lot has changed, both in terms of the City's transport network and also in the wider policy, plan and strategy context.

"Working in Partnership for Aberdeen", Aberdeen's SNP and Liberal Democrat partnership statement, contains a commitment to "Delivering a revised Local Transport Strategy". Furthermore, Aberdeen City Council's delivery Plans for 2021/22 and 2022/23 contain the policy statements to "Refresh the Local Transport Strategy" and note that this should be done following the review of the Regional Transport Strategy (RTS). The RTS was formally adopted in November 2021 so development of the next LTS can begin.

To begin this process, it is necessary to establish the main issues that the next LTS will have to cover. This involved.

- Reviewing the 190 actions from the previous LTS (2016-2021) to see what had been achieved, what was still under development and what had not been taken forward.
- Reviewing progress against the 43 Key Performance Indicators (KPIs) in the previous LTS.
- Undertaking a round of public and stakeholder consultation to ask respondents what they thought the main issues were. This attracted 387 responses.
- Reviewing the relevant policies, plans, strategies and projects at National, Regional and Local level to establish what had changed since the previous LTS.

From this, and in line with Scottish Transport Appraisal Guidance (STAG) principles, the main drivers, challenges and opportunities for the next LTS have been established. This has allowed Transport Planning Objectives (TPOs) to be developed to ensure that the next LTS is able to meet these, along with Outcomes, Outputs and a new Vision to tie these all together.

Given that so many targets, already set at National level, go to 2030, it is proposed that the next LTS will span the period to 2030, rather than just being a 5-year window.

Having undertaken these aspects, the next stage of the STAG process is to generate options, or approaches, for the next LTS to take. Six draft options have been developed.

These six draft options will then be taken forward for appraisal against the TPOs and the STAG Criteria. These are presented in the table below.

Table 1 – TPOs and STAG Criteria

Transport Planning Objectives (TPOs)	Scottish Transport Appraisal Guidance (STAG) Criteria
TPO1 – Climate and Environment - Reduce the negative impact of transport on the climate and the environment in Aberdeen	S1. Environment
TPO2 – Health – Improve transport opportunities in Aberdeen that help enable and promote healthy lives and give access to healthcare	S2. Climate Change
TPO3 - Safety – Improve the safety of the Aberdeen transport network and reduce safety issues for users.	S3. Health, Safety and Wellbeing
TPO4 - Economy - Ensure more efficient movement of people and goods across, into and from both Aberdeen city and the whole region.	S4. Economy
TPO5 - Accessibility/ inclusivity/ user-friendly – Improve the user-friendliness of the Aberdeen transport network, making it more accessible and inclusive	S5. Equality and Accessibility
TPO6 - Resilience - Ensure the Aberdeen transport network is more resilient and can react to unplanned circumstances and extreme weather	S6. Feasibility
TPO7 – Technology – Ensure Aberdeen has a transport network that can better adapt to changes in technology and capitalises on existing technological opportunities.	S7. Affordability
TP08 – Modal shift – Reduce the need to travel and reduce dependency on the private car in Aberdeen	S8. Likely public acceptability

This will then allow the best scoring approach to be selected and a draft LTS to be developed.

Section 1 – A New Local Transport Strategy

1.1 What is an LTS and why do we need a new one?

- 1.1.1 The Aberdeen Local Transport Strategy (LTS) sets out the City's ambitions for the development of the transport network, traditionally over a five-year period. This includes a vision and objectives for the City's transport network which will inform an action plan to be completed over the lifespan of the strategy to improve the transport network. It deals with all modes and aspects of transport including walking, wheeling, cycling, public transport, freight, taxis, motorcycles, car sharing, car clubs, car and van use, parking and low carbon fuels as well as the relationship between transport and other areas such as land use, placemaking, the economy, development of communities, health and the environment. The LTS is informed by the National and Regional transport policies, strategies, plans and projects, along with those relating to economic, environmental, health and social factors at National, Regional and Local levels. It also relies on input from members of the public and stakeholders to ensure it reflects the needs of people and businesses.
- 1.1.2 The current Aberdeen LTS was adopted in 2016. "Working in Partnership for Aberdeen", Aberdeen's SNP and Liberal Democrat partnership statement, contains a commitment to "Delivering a revised Local Transport Strategy". Furthermore, In its Council Delivery Plans for 2021/22 and 2022/23, Aberdeen City Council have the policy statement to "Refresh the Local Transport Strategy" and note that this should be done following the review of the Regional Transport Strategy (RTS). The RTS was formally adopted in November 2021, paving the way for development to start on the next LTS.

1.2 Developing the next LTS

- 1.2.1 The development of the next Aberdeen LTS will be based around the Scottish Government's Scottish Transport Appraisal Guidance (STAG) process. A Core Team, made up of officers from Aberdeen City Council, NESTRANS, Aberdeenshire Council and NHS Grampian, has been formed to oversee the process and agree key stages.
- 1.2.2 In order to undertake a STAG-based assessment, the first stage is to establish the main issues that the LTS should cover. This involved:
 - Reviewing the 190 actions from the previous LTS (2016-2021) to see what had been achieved, what was still under development and what had not been taken forward.
 - Reviewing progress against the 43 Key Performance Indicators (KPIs) in the previous LTS
 - Undertaking a round of public and stakeholder consultation to ask respondents what they thought the main issues were. This attracted 387 responses.
 - Reviewing the relevant policies, plans, strategies and projects at National, Regional and local level to establish what had changed since the previous LTS.

1.2.3 Further details of the above can be found in Appendices 1,2,3 and 4 (these will be available online).

Section 2 – What was achieved under the previous LTS?

2.1 Reviewing the Actions from the previous LTS

2.1.1 The summary of progress of the 190 actions from the previous LTS are presented in the following table:

Table 2 – Review of current LTS Actions

Number which are being achieved	142 (75%)
Number which are underway	31 (16%)
Number which have not been realised	10 (5%)
Number which cannot be reported upon due to insufficient	7 (4%)
information	, ,

- 2.1.2 A summary of the key fundings is listed below:
 - A Sustainable Urban Mobility Plan (SUMP), Active Travel Action Plan and Electric Vehicle (EV) Framework are all adopted and sit as daughter documents to the LTS. They all go beyond the lifespan of the current LTS.
 - A Roads Hierarchy study, subsequent multi-modal corridor studies, strategic car parking review, origin and destination study have all been completed or initiated to better understand and plan the movement of people and goods.
 - A low emission zone for the city centre has been developed and became operational in May 2022
 - A Masterplan is developing for the Beach and the City Centre Masterplan is being refreshed
 - 20 Noise Management Areas and 4 Quiet Areas have been declared in Aberdeen
 - The walking and cycling network and supporting facilities continue to grow and improve
 - A Bike Hire contract has been awarded and set up is underway.
 - Enhanced CCTV capable of counting walking and cycling movements is being rolled out in 43 locations across the city.
 - 32 of the Council's 45 primary schools are offering Bikeability Levels 1 and
 - An I-Bike Officer has been working with schools to promote cycling since 2017.
 - An I Bike Communities officer has been supporting this work, working with adults to promote cycling since 2022.
 - The Aberdeen Walking and Cycling Index (WACI) was published in 2022.
 - In 2018, the North East Bus Alliance (replacing the former Local Authority Bus Operator Forum (LABOF)) was established with a revised Terms of Reference and Quality Partnership Agreement.

- A successful bid was made to Transport Scotland's Bus Partnership Fund of £12M including support for Aberdeen Rapid Transit
- Craibstone Park and Ride delivered.
- Contactless payment on buses
- Opening of Kintore station and ongoing improvements to Aberdeen railway station
- Completion of rail track redoubling project between Aberdeen and Inverurie.
- Aberdeen Western Peripheral Route and Balmedie to Tipperty Improvement opened.
- Work ongoing to progress improvements to Berryden Corridor and South College Street
- The Aberdeen Car Club, run under contract with the Council. continues to grow and to green its fleet
- Two hydrogen filling stations are now operational in the city
- The network of EV charge points continues to grow, both with Council organised installations and those organised by other organisations
- Cashless parking, as of April 2021, is available in all of the Council's controlled parking zones
- A review of licencing requirements is currently being undertaken with the Council's legal and Licencing colleagues to increasing the number of ultra low or low emission vehicles onto the taxi and PHC fleets.
- Revision of the Council's own Travel Plan has been delayed due to COVID-19 related factors.
- A Car Parking Action Plan was delayed due to COVID-19 factors and changes being made to the City Centre and Beach areas.
- 2.1.3 This shows that, although much has been achieved, many of the actions were just the starting point for realising much greater transport improvements and need to be further developed, either through their implementation or further works while some others are yet to be realised. Therefore a case exists for a new LTS to further build on and realise what has already been achieved and across all modes.

2.2 Monitoring of LTS Outcomes and Indicators for the 2016-2021 LTS

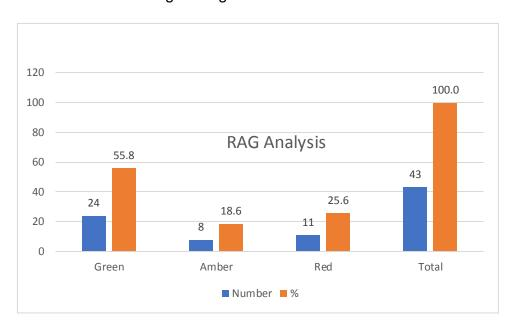
2.2.1 This section provides a brief overview of the results of a monitoring report carried out on the current Local Transport Strategy 2016-2021 and provides some commentary on the performance of the strategy against a set of original indicators set in 2016 and against the six main outcomes in the strategy.

2.2.2 The 6 main outcomes were

- Increased modal share for public transport and active travel;
- Reduced the need to travel and reduced dependence on the private car;
- Improved journey time reliability for all modes;
- Improved road safety within the City;
- Improved air quality and the environment; and,

- Improved accessibility to transport for all.
- 2.2.3 Based on the 43 indicators that were set for monitoring the LTS, Chart 1 shows the results below.

Chart 1 – Progress against the 43 indicators



- 2.2.4 The green indicators show improvement. These include improvements in adult walking and cycling to work and working from home, cycling to school, usage of the Kingswells Park and Ride, membership of the car club, air quality and decreases in private car use, in accident and casualty rates. Cost of public transport relative to inflation had also fallen overall while cost of city centre parking, relative to inflation, had risen.
- 2.2.5 The amber indicators were for things that stayed largely the same. These included changes in travel to work by rail and the number of drivers reporting congestion delays.
- 2.2.6 For the red indicators, those which had gone in the wrong direction, these included taking the bus to work and school, usage of the Bridge of Don Park and Ride, satisfaction with bus punctuality and numbers of Noise Management Areas.
- 2.2.7 However, due to the small sample sizes and the lag in available data, meaning that data was only available up to 2019, it was felt that this did not truly represent the full picture and failed to fully represent the changes that have recently affected the transport network such as the effects of the Aberdeen Western Peripheral Route (AWPR) opening and the effects of COVID-19. Therefore, a comparator set of data using the Council's City Voice surveys was used to ascertain whether any trends could be established in the

- data. On comparing the data this showed similar results to the original indicators, although it was not possible to do a direct comparison as the questions asked in the City Voice surveys were different to the questions asked in the Scottish Household Surveys (SHS), which were one of the main sources of data for the original indicators.
- 2.2.8 Taking both new and original sources into account, a Red, Amber Green (RAG) analysis of the 6 current LTS outcomes, presented below in Table 3, shows that most outcomes have remained relatively stable, with only two having shown modest increases. This is due mainly to mixed results in the indicators with some indicators having increased slightly, whilst others have declined slightly, therefore cancelling out each other, thus showing no change overall. There is therefore the opportunity for the next LTS to build on this modest start to achieve the wider aim of increasing modal shift to active and sustainable travel by providing both the infrastructure and opportunity for more sustainable travel modes. It also provides a great opportunity to look at how future outcomes are monitored and whether new sources of data are required.

Table 3 – RAG analysis of the current LTS outcomes

Outcome	Sources	RAG Analysis
Increased modal share for public transport and active travel	SHS and Hands Up Scotland Survey (HUSS), City Voice	=
Reduce the need to travel and reduce the dependence on the private car	SHS and Aberdeen City Council (ACC) Internal Data, City Voice	↑
Improved journey time reliability for all modes	Scottish Transport Statistics (STS), City Voice	↑
Improved road safety within the city	STS, City Voice	=
Improved air quality and the environment	ACC Internal Data	=
Improved accessibility to transport for all	Operator's websites, Nestrans Monitoring Report 2020 and Passenger Focus, City Voice	=

2.2.9 The infographics below for the SHS and STS data and City Voice "Travel to work" data show the percentage reduction or increase for each transport mode. SHS/ STS data spans 2015 to 2019 (the latest year available) with City Voice spanning 2017-2020. It can be seen that although they are not directly comparable, the data is relatively similar with both showing modest increases or decreases as appropriate

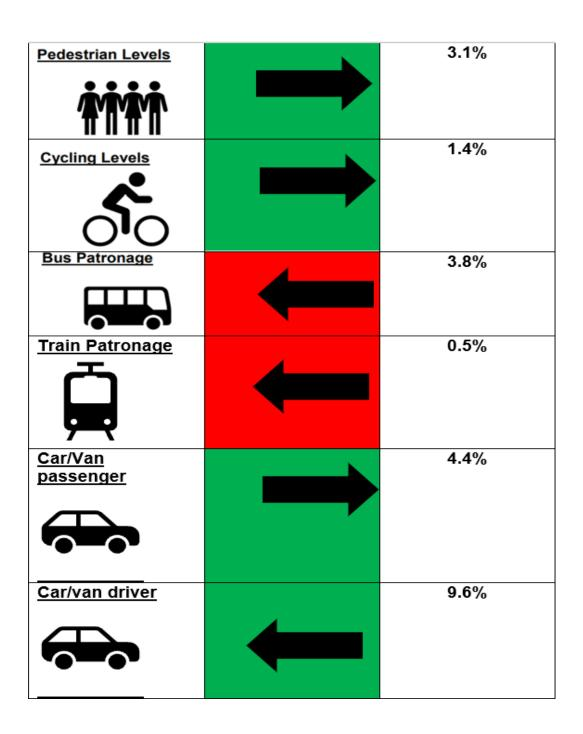
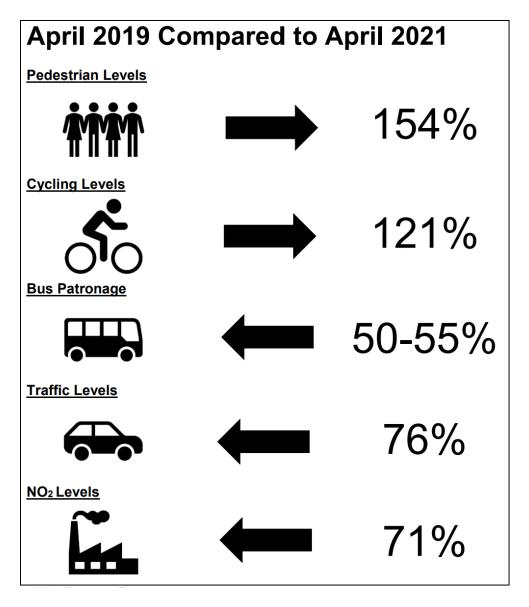


Chart 3 – City Voice Infographic

Pedestrian Levels		2.7%
- Cuestilali Levels		
Cycling Levels		0.3%
•		
Rue Batronage		0.531
Bus Patronage	4	2.8%
Park and Ride		1.1%
P+[o		
Train Patronage		0.2%
<u>Car</u>		4.5%
Car Passenger		1.4%
<u>Motorbike</u>		0.1%

2.2.10 However, they, do not take account of the effects of COVID-19. Therefore, data was collected internally both by the Council and Nestrans, together with Transport Scotland data to examine the effect that the COVID-19 pandemic has had on the city's transport network. The final infographic below shows the change between pre-COVID figures in 2019 and the same month two years later. In this case the percentages are shown differently so anything over 100% is an increase and an amount like 71% means something is at 71% of its previous level. There was a significant rise in walking and cycling, whilst both car use and public transport usage showed significant reductions. Given that the advice was to stay at home, except for essential journeys and to work from home, this was perhaps to be expected. It was also perhaps to be expected that NO2 levels would fall too, given that transport is a major contributor to NO2 levels.

Chart 4 – COVID Data monitoring



2.2.11 What is clear from the Covid infographic is the dramatic effect that a major shock, can have on the transport system. However, it also shows the

opportunities that can arise if radical and ambitious policies and targets are implemented in an effort to reach net zero and achieve a true shift in travel behaviour to more sustainable travel modes.

2.2.12 Restrictions have been lifted following the second lockdown. Comparisons with February 2019 and February 2022 are shown in Table 4 below

Table 4 - Mode share changes between 2019 and 2022

Mode	% change in level in February 2022 compared with February 2019
Walking	+43%
Cycling	-32%
Bus	-40%
Traffic	-19%

- 2.2.13 This shows that walking levels remain higher than pre-pandemic levels.

 Although traffic levels and public transport usage have grown compared with levels during the pandemic they still remain lower than pre-pandemic ones.

 Cycling, which experienced growth during the pandemic has now reduced to below the pre-pandemic level at the monitoring sites.
- 2.2.14 Travel behaviour studies, undertaken at Regional level by NESTRANS during COVID-19 restrictions, show that there is still apprehension from the public about the risk of contracting Covid through using public transport with nearly 80% of people stating they have concerns. This is despite the stringent cleaning routines that operators have put in place. There is therefore a need for a publicity campaign to promote public transport as being a safe mode of transport as the recovery continues.
- 2.2.15 Longer term, almost half of the respondents said they would like to work more flexibly. There is also an expectation that video conferencing will become the norm with the majority (84%) of respondents to the survey in January 2022, anticipating that virtual meetings will replace some, or all, face to face business meetings/ trips once all restrictions were lifted.
- 2.2.16 It is clear therefore that Covid will have an effect on how we work and travel and that there will be opportunities to be gained from this change in attitudes and behaviour. The next version of the LTS must therefore take account of this change in attitudes and behaviours and take advantage of the opportunities created by the changing attitudes to travel.
- 2.2.17 A more detailed account of this can be found in Appendix 4. (This will be available online)

<u>Section 3 – What do public and stakeholders regard as the main issues for transport?</u>

3.1 Main issues public consultation

- 3.1.1 The Aberdeen Local Transport Strategy main issues consultation was published online for responses for a period of 6 weeks from 4th October to 14th November 2021. A total of 384 online responses were received. 15 questions were asked; of which 10 were in direct relation to the local transport strategy and the remaining 5 were demographic questions.
- 3.1.2 The consultation was open to both members of the public and organisations. A range of key stakeholders were also contacted directly and were asked to respond to the questionnaire. In addition to the 384 online responses, 3 stakeholders also submitted written responses NESTRANS, Aberdeenshire Council and The Aberdeen Cycle Forum. NESTRANS and Aberdeenshire Council both required committee/ board approval of their responses prior to submission so could not submit in the online survey format. The views of the Aberdeen Cycle Forum did not follow the questionnaire template but were consistent with other comments from the online survey concerning active travel, particularly around the issues.
- 3.1.3 Of the 387 responses received, 373 (96%) responses were from individuals, while 12 (4%) responses were on behalf of an organisation.

3.2 Challenges

3.2.1 When asked to identify what they thought were the current and future problems affecting transport, the following, Shown in Table 5, emerged as the most popular answers:

Table 5 – Current and Future Challenges

Current Challenges	Future Challenges
Congestion/Traffic Bottlenecks	Continued Car-Dependency
Emissions/Pollution/Climate Change issues	More Congestion/Traffic Build-up
Lack of / Limited Public Transport Options	Continued Pollution/Emissions
Unreliable/Poor Bus Services	Continued Lack of Public Transport Options
Too Many Cars/Heavy Car- Dependency	Further Decline of the City Centre
Lack of Cycling Infrastructure & Facilities	Inequality/Socio-economic Disparity
Expensive Public Transport Fares	Limited/Insufficient EV Charging Infrastructure
Declining Patronage of the City Centre	Continued Lack of Cycling Infrastructure
Indiscriminate Parking/Lack of Parking Enforcement	Continued User Conflict on Limited Infrastructure between Pedestrians, Cyclists, and motorised vehicles
Lack of Integrated Public Transport Services	Pressure on the Transport System due to New Developments

Closure of Union Street	Continued closure of Union Street will further
	exacerbate congestion around the City Centre

3.3 Opportunities

3.3.1 When asked to identify what they thought were the current and future opportunities affecting transport, the following, shown in Table 6, emerged as the most popular answers:

Table 6 – Current and Future Opportunities

Current Opportunities	Future Opportunities
Provision of Better Bus Services including Routing, Fares, Wayfinding Information & Bus Hubs	Improve the Public Transport System/Increase Public Transport Options such as more local Train Stations, Tram or Subway
Increase Uptake of Active Travel / Create an Environment that facilitates more Walking & Cycling / Provide Safe Cycling Infrastructure such as protected cycle lanes, storage facilities, comprehensive network	More Regular Bus and Train Services & Cheaper Fares
Encourage More Clean Fuel Public Transport e.g. Hydrogen/Electric Buses/Vehicles	Better EV Charging Network/Increase EV Charging Points
Provide A Good Transport System That is Well-Linked & Connected	Better Enforcement of Parking & Driving Offences
Decrease Road Traffic/Create Less Carcentric Transport System	Implement Safer Cycle Networks/Segregated Lanes
Increase Access to the City Centre to Keep It Alive	Link Rail Transport to the Airport
Increase EV charging Points/Infrastructure	Increase Number of car club EVs
Enforce the Use of Park & Rides	Build a Park & Ride South of Aberdeen with Good Cycle Facilities
Open Castlegate to Buses Linking It to The Beach Area	Encourage the Use of Park & Rides also Making It a Bus Hub
Pedestrianise Union Street/Open to Bus & Taxi	Reduce Number of Cars On Roads

3.3.2 Rather than opportunities – external factors or other projects which could actually assist the development of the transport network – this list read more like a list of solutions to problems. Were this exercise to be repeated it may be beneficial to amend the wording of the question. However, the feedback obtained will still prove useful in establishing what respondents consider to be the main solutions or projects to focus upon.

3.3.3 From the direct stakeholder responses, from NESTRANS and Aberdeenshire Council, the following key opportunities, shown in Table 7, emerged:

Table 7 – Key Opportunities

Changing attitudes to walking and cycling as a result of COVID-19 pandemic	New developments where sustainable transport, and its encouragement, can be built in from the start
Changing national standards for cycle infrastructure	Multi-modal corridor studies
Increasing demand for rail travel	City centre masterplan
Low emission zone	Sustainable transport hierarchy
Bus partnership fund	Further hydrogen refuelling opportunities

3.4 What does and does not work well

3.4.1 On the question of what currently works well or not in Aberdeen with respect to transport, there were 324 online responses to what works well and 354 online responses to what does not work well. Outlined in Table 8 below are the 10 most frequently mentioned responses.

Table 8 - What does and does not work well

What Works Well	What Does Not Work Well
Walking/Pedestrian Areas/Wide	Irregular Pavement Surfaces
Pavement in City Centre & Beach	
Easy to Navigate City by Car	Bus Services
The Aberdeen Western Peripheral	Expensive Taxi Fare/Poor Late Night
Route Taking Through Traffic Out of	Taxi Availability
The City	
Car Clubs	Public Transport
	Integration/Interconnection
Airport Shuttle Bus	Priority Given to Cars/Car-centric
	Aberdeen
Taxi Service/Some Bus Routes	High Number of Vehicles on Union Street
Uptake of Hydrogen Buses/ Electric	High Parking Charges/Insufficient
Vehicles	Parking
Union Street Closure/Spaces for	Potholes/Road Maintenance
People	
Lighter Traffic due to Remote Working	Substandard Cycle Network/Short Cycle
	Lanes/Motorists Parking on Advisory
	Cycle Lanes/Lack of Segregated Cycle
	Lanes/Narrow Shared Use Paths

Rail Service	C	Poor Rail Network/Lack of Rail Connection to Airport/Limited Number of
		Frain Stations/Lack of Train Stations,
	T	Fram/Tube

3.4.2 A frequently mentioned response that has not been included in the table for what works well was the response *Nothing/NotMuch/Nota Lot/Unsure*. Around 114 respondents registered this as their response.

3.5 Potential solutions

3.5.1 Respondents were then asked to suggest solutions for things that do not work well in Aberdeen; there were 313 online responses, and the following, in Table 9, are the most frequently mentioned:

Table 9 – Potential Solutions

1.)	Prioritise Active Travel and Provide Dedicated Cycle Infrastructure that is Segregated, Safe & Well-Linked
2.)	Improve Bus Services by Making Fares Cheaper, Services Efficient & Reliable, Placing More Buses on More Routes, Better Co-ordination of Bus Connections
3.)	Provide More Charging Points for Electric Vehicles
4.)	Improve Public Transport Links and infrastructure as well as Integration with Active Travel
5.)	Open Union Street
6.)	Use Park & Rides/Make Bridge of Don Park & Ride a Transport Hub for the North of Aberdeen

3.6 Other areas that transport should complement and enable

3.6.1 Respondents were next invited to rank 7 factors that the transport system should take account of in the order of *most important* to *least important* on a scale of 1 to 7 respectively (with a score of 1 being highest importance). The scores that online respondents provided for each of the activities were totalled up and divided by the number of respondents to each activity which gave the following average scores, shown in Table 10:

Table 10 – Other areas that transport should complement and enable

Factor	Score (out of 7)	Rank
Enabling communities/ people	2.8	1
Environment	3.1	2
Economy	3.3	3
Physical Health	3.4	4
Mental Health	3.5	5
Land Use	3.7	6
Placemaking	4.2	7

3.6.2 The accompanying comments suggested that not everyone was very familiar with the concept of placemaking. Again, this may benefit from better explanation in a future questionnaire.

Section 4 – Changes to the policy and strategy context since 2016 which could impact upon a new LTS

4.1 Table 11 below shows the key Policies, Plans, Studies and Strategies at National, Regional and Local level which will inform the next LTS. These are colour coded depending on whether they are National (peach), Regional (blue) or Local (green)

Table 11 - Key Policies, Plans, Studies and Strategies

National Transport Strategy 2		Forest and Woodland Strategy for Aberdeenshire and Aberdeen
Strategic Transport Projects Review 2	, , ,	River Dee Catchment Management Plan
2019	Draft infrastructure investment for Scotland 2021/2 – 2025/6	North East Flood Risk Management Plan
	Consultation on changes to building standards	Aberdeen Local Development Plan
5 5	Free bus travel to under 22s	Aberdeen Local Development Plan Transport and Accessibility Supplementary Guidance
	National Flood Risk Assessment 2018	Aberdeen Local Development Plan Planning Obligations Supplementary Guidance

Cycling by Design	Nestrans 2040 - Regional	Working in Partnership for
Cycling by Design		Aberdeen – Aberdeen's SNP and Liberal Democrat
		Partnership agreement
Cycling Action Plan for Scotland		Aberdeen Local Outcome Improvement Plan
National Walking Strategy		Mobility Strategy: Net Zero Aberdeen
Active Travel Task Force Delivery Plan		Aberdeen City Council Delivery Plan
Active Travel Outcomes Framework 2019		Aberdeen Active Travel Action Plan
Rail Enhancements and Capital Investment Strategy	Nestrans Park and Ride Study - Final Report	Aberdeen Sustainable Urban Mobility Plan
Scotland's Accessible Travel Framework	Nestrans Rail Action Plan	Aberdeen Electric Vehicle Framework
Smart and Integrated Ticketing and Payments Delivery Strategy 2018	Distribution Strategy	Aberdeen Net Zero Vision and Strategic Infrastructure Plan
Scotland's National Marine Plan	5	Aberdeen City Centre Masterplan
Cleaner Air for Scotland 2	Nestrans – Final Assessment of Freight in Aberdeen and Aberdeenshire 2020	Aberdeen Core Paths Plan
National Low Emission Framework		Council Climate Change Plan 2021-2025
A Network Fit For The Future: Draft Vision for Scotland's Public Electric Vehicle Charging Network (Jan 2022)		Aberdeen Hydrogen Strategy
Scotland's Road Safety Framework to 2030. Climate Change (Emissions Reduction Targets) (Scotland) Act 2019	Regional Parking Strategy North East casualty	Aberdeenshire Local Transport Strategy Local COVID-19 response planning
Climate Change Delivery Plan	Nestrans – Covid 19 Travel Behaviour Study	Aberdeen Adapts: Climate Adaptation Framework
Air Quality (Scotland) Regulations	North East Scotland Roads	
Climate Ready Scotland: Climate Adaptation Programme 2019-2024	•	Road Safety Plan for Aberdeen City (2019-2022)
The Low Emission Zones (Emission Standards, Exemptions and	Aberdeen City and Shire Strategic Development Plan	Aberdeen Open Space Strategy

Enforcement) (Scotland) Regulations 2021		
Reduction in Car km Route	North East Scotland Regional Economic Strategy	North and South Dee studies
Scottish Energy Strategy	City Region Deal	Aberdeen Air Quality Action Plan
,		Aberdeen Agglomeration Noise Action Plan

<u>Section 5 – Turning these findings into a new LTS</u>

5.1 Key drivers

- 5.1.1 Having reviewed the findings from the review of the previous LTS, the public and stakeholder consultation and examined the key policies, plans and strategies, the Key Drivers for a new LTS could be established along with a finalised list of challenges and opportunities
- 5.1.2 The <u>key drivers</u> for the next LTS, emerging from the review of transport context, consultation and current LTS are:

Climate and Environment – Adaptation and Mitigation

- Net Zero Emissions targets (Decarbonising of the transport sector, contributing to Net Zero by 2045, SG).
- Reduction of car km by 20% by 2030 (SG Climate Change Action plan).
- 50:50 mode split between car and sustainable transport by 2040 with higher sustainable ratio in urban areas (NESTRANS RTS).
- Reduction in proportion of journeys by car drivers to less than 50% by 2030 (Net Zero Aberdeen Routemap)
- Nature crisis Addressing the nature crisis by protecting/ managing 26% of Aberdeen's area for nature by 2026 (ACC LOIP)
- Addressing climate change by reducing Aberdeen's carbon emissions by at least 61% by 2026 and adapting to the impacts of our changing climate (ACC LOIP)
- Declaration of a Climate and Nature Emergency in Aberdeen (Council Administration)
- Work with partners to deliver a just transition to net zero and plan to make Aberdeen a net-zero city by no later than 2045, and earlier if that is possible (ACC Partnership statement)

Health

- Air quality issues (Air cleaner than WHO standards by 2040 for transport emissions, NESTRANS RTS).
- Improve the physical health and wellbeing of people (ACC LOIP).

 Safety (Zero fatalities on the road network by 2040 (NESTRANS RTS), 50% reduction in people killed by 2030, 50% reduction in people seriously injured by 2030, 60% reduction in children (aged <16) killed by 2030, 60% reduction in children (aged <16) seriously injured (Scotland's Road Safety Framework to 2030)

Economy and Efficiency

- Supporting the economy (No one will suffer due to poverty by 2026, ACC LOIP).
- Need to make best use of the existing transport network (NESTRANS RTS).
- Maintenance and management.

Technology

- Phase out the need for petrol and diesel cars and vans by 2030 (SG),
- Global development of Mobility As A Service (MaaS)
- Improvement to IT technologies allows more information and services to be accessed virtually
- Evidence that young people see phone and connectivity as main status symbol nowadays rather than car

Placemaking

- Placemaking (20 minute neighbourhoods NPF4)
- 20% reduction in traffic needed for CCMP
- Accessibility issues (Accessibility for all (NESTRANS RTS)).
- Promoting a positive 'sense of place' design/materials/soft landscaping/maintenance

5.2 Key Challenges and Opportunities

5.2.1 The following key challenges and opportunities emerging from the review are;

Challenges

- People do not feel safe cycling and feel there is a lack of cycling facilities on routes.
- Key destinations, such as the city centre and the bus/ rail station need better active travel links.
- People, especially children, and even more so girls, are not getting enough of their recommended exercise.
- Declining public transport patronage, exacerbated by COVID-19 restrictions.
- Condition of roads, footways and pathways.
- Enforcement of illegal parking and poor road user behaviour.
- Greenhouse gas emissions plus noise and air pollution from transport.
- Congestion.

- Lack of public places to charge EVs, especially for those who cannot charge at home.
- Ageing population
- Transport inequalities
- Declining patronage of city centre
- Mitigating the transport impact of new developments
- Meeting National, Regional and Local Targets

Opportunities

- Bus Partnership Fund Multi-modal corridor studies being undertaken to identify opportunities for active and sustainable travel and funding to develop the business case for Aberdeen Rapid Transit. The fund also offers a mechanism for delivery
- City Centre Masterplan refresh and Beach Masterplan.
- NPF4 recognises Aberdeen Harbour, Aberdeen Rapid Transit and National walking, wheeling and cycling. network as National Developments.
- STPR2 recognises Aberdeen Rapid Transit as a major opportunity for the North East along with Active Travel freeways and cycle parking hubs, rail improvements between Aberdeen and the central belt and identifies improved port and freight opportunities.
- Partnership working to share ideas and deliver projects.
- Changes to work related travel brought about by COVID-19 more people working from home more often.
- City Centre Low Emission Zone
- Locking in Strategic improvements road and rail. AWPR provides route for strategic traffic round the city to allow more space to be given to more sustainable transport modes in city while double tracking of railway line to north-west of Aberdeen creates more capacity to facilitate more rail improvements
- Improved digital capabilities.
- External Funding opportunities from National, Regional and Local bodies are available to facilitate improvements to the transport network without being wholly reliant on Council funding.
- New Regional Transport Strategy, NESTRANS 2040, now adopted and can inform new LTS
- Transport (Scotland) Act 2019, provides new powers and opportunities for Local Authorities around bus services, parking, enforcement, low emission zones, roadworks, smart ticketing and workplace parking licensing

5.3 STAG Process

5.3.1 Establishing these key Drivers, Challenges and Opportunities is the first stage of the Strategic Transport Appraisal Guidance (STAG) based process.

5.3.2 Having done this, the next stage is the setting of specific Transport Planning Objectives (TPOs) to inform the content and strategic direction of the next LTS, and address the Drivers, Challenges and Opportunities.

5.4 Transport Planning Objectives

- 5.4.1 Eight Transport Planning Objectives (TPOs) are proposed
 - TPO1 Climate and Environment Reduce the negative impact of transport on the climate and the environment in Aberdeen
 - TPO2 Health Improve transport opportunities in Aberdeen that help enable and promote healthy lives and give access to healthcare
 - TPO3 Safety Improve the safety of the Aberdeen transport network and reduce safety issues for users.
 - TPO4 Economy Ensure more efficient movement of people and goods across, into and from both Aberdeen city and the whole region.
 - TPO5 Accessibility/ inclusivity/ user-friendly Improve the user-friendliness of the Aberdeen transport network, making it more accessible and inclusive
 - TPO6 Resilience Ensure the Aberdeen transport network is more resilient and can react to unplanned circumstances and extreme weather
 - TPO7 Technology Ensure Aberdeen has a transport network that can better adapt to changes in technology and capitalises on existing technological opportunities.
 - TP08 Modal shift Reduce the need to travel and reduce dependency on the private car in Aberdeen
- 5.4.2 Tables demonstrating how the TPOs fit with the Key Drivers, Opportunities and Challenges are shown below

Table 12 - TPOs versus Key Drivers

Key Driver	TPO							
	1	2	3	4	5	6	7	8
Climate and								
Environment -								
Adaptation and								
Mitigation								
Net Zero Emissions	Χ							Χ
targets								
(Decarbonising of the								
transport sector,								
contributing to Net								
Zero by 2045, SG).								
Reduction of car km	Χ	Χ	Χ					Χ
by 20% by 2030 (SG								
Climate Change								
Action plan).								

Key Driver	TPO 1	TPO 2	TPO 3	TPO 4	TPO 5	TPO 6	TPO 7	TPO 8
50:50 mode split between car and sustainable transport by 2040 with higher sustainable ratio in urban areas (NESTRANS RTS).	X	X	X	X	X	X		X
Reduction in proportion of journeys by car drivers to less than 50% by 2030 (Net Zero Aberdeen Routemap)	X	X	X	X	X	X		X
Nature crisis - Addressing the nature crisis by protecting/ managing 26% of Aberdeen's area for nature by 2026 (ACC LOIP)	Х	X				X		
Addressing climate change by reducing Aberdeen's carbon emissions by at least 61% by 2026 and adapting to the impacts of our changing climate (ACC LOIP)	X							X
Declaration of a Climate and Nature emergency in 2023	X							Х
Work with partners to deliver a just transition to net zero and plan to make Aberdeen a net-zero city by no later than 2045, and earlier if that is possible (ACC Partnership statement) Health	X							X
	V	V	V		V			
Air quality issues (Air cleaner than WHO standards by 2040 for transport emissions, NESTRANS RTS).	X	X	X		X			

4					TPO	TPO	TPO
1	2	3	4	5	6	7	8
X	Χ			Χ	X		
	V	V	V	V			V
	^	^	^	^			X
	V		V	V			
	X		X	X			
		Χ	Χ	X	Χ	X	Х
			7				\ \ \ \ \ \ \ \ \ \ \ \ \ \ \ \ \ \ \
	Χ	Χ	Χ	Χ	Χ	Х	Χ
X	Χ				X	X	
	V		V	V		V	N/
X	X		X	X	X	X	X
				V	V	V	X
				^	^	^	^
						Y	Χ
						^	^
Χ	Χ	X	X	X	X		Х
		X X X X					

Key Driver	TPO 1	TPO 2	TPO 3	TPO 4	TPO 5	TPO 6	TPO 7	TPO 8
20% reduction in traffic needed for CCMP	X	X	X	X	X	X	X	X
Accessibility issues (Accessibility for all (NESTRANS RTS)).			X		Х			
Promoting a positive 'sense of place' - design/materials/soft landscaping/maintena nce		X	X	X	X	X		X

Table 13 - TPOs versus Challenges and Opportunities

	TP01	TP02	TP03	TP04	TP05	TP06	TP07	TP08
Challenges								
People do not feel safe cycling and feel there is a lack of cycling facilities on routes.			X		X			X
Key destinations, such as the city centre and the bus/rail station need better active travel links.	X	X	X	X	X	X		X
People, especially children, and even more so girls, are not getting enough of their recommended exercise.		X	X		X			X
Declining public transport patronage, exacerbated by COVID-19 restrictions.			X		X	X	X	X
Condition of roads, footways and pathways.		X	X	X	X	X	X	X
Enforcement of illegal parking and poor road user behaviour.	X	X	X	X	X	X		X

	TP01	TP02	TP03	TP04	TP05	TP06	TP07	TP08
Challenges	11 01	11 02	11 03	11 04	11 03	11 00	11 07	11 00
Greenhouse gas	Х	Х	Х		X			Χ
emissions plus	^		^					
noise and air								
pollution from								
transport.								
Congestion.	Χ					Χ		Χ
Lack of public	X			Χ	Χ	X	Χ	
places to charge						,		
EVs, especially for								
those who cannot								
charge at home.								
Ageing population		Χ	Χ		Χ			
Transport		X	X	Χ	X	Χ		Χ
inequalities								
Declining	Χ	Х	Χ	Χ	Х	Χ	Χ	Χ
patronage of city		, ,						1
centre								
Mitigating the	Χ	Х	Χ	Χ	Х	Χ	Х	Χ
transport impact of								1
new developments								
Meeting National,	Χ	Х	Χ	Χ	Χ	Χ	Х	Χ
Regional and Local								
Targets								
Opportunities								
Bus Partnership	Χ	Χ	Χ	Χ	Χ	Χ	Χ	Χ
Fund - Multi-modal								
corridor studies								
being undertaken								
to identify								
opportunities for								
active and								
sustainable travel								
and funding to								
develop the								
business case for								
Aberdeen Rapid								
Transit. The fund								
also offers a								
mechanism for								
delivery								
City Centre	Χ	X	X	Χ	X	Χ		X
Masterplan refresh								
and Beach								
Masterplan.								

	TP01	TP02	TP03	TP04	TP05	TP06	TP07	TP08
Opportunities	11 01	11 02	17 00	11 04	11 00	11 00	11 01	11 00
NPF4 recognises Aberdeen Harbour, Aberdeen Rapid Transit and National walking, wheeling and cycling. network as National Developments.	X	X	X	X	X	X	X	X
STPR2 recognises Aberdeen Rapid Transit as a major opportunity for the North East along with Active Travel freeways and cycle parking hubs, rail improvements between Aberdeen and the central belt and identifies improved port and freight opportunities.	X	X	×	X	X	X	X	X
Partnership working to share ideas and deliver projects.	Х	X	X	X	X	X	X	X
Changes to work related travel brought about by COVID-19 – more people working from home more often.	X		X	X			X	X
City Centre Low Emission Zone	Х	Х	Χ			X	X	X
Locking in Strategic improvements — road and rail. AWPR provides route for strategic traffic round the city to allow more space to be given to more sustainable transport modes in city while double	X	X	X	X	X	X		X

tracking of railway line to north west of Aberdeen creates more capacity to facilitate more rail improvements	TP01	TP02	TP03	TP04	TP05	TP06	TP07	TP08
Challenges		0_				55		
Improved digital capabilities.	X					X	Х	X
External Funding opportunities from National, Regional and Local bodies are available to facilitate improvements to transport network without being wholly reliant on Council funding.	X	X	X	X	X	X	X	X
New Regional Transport Strategy, NESTRANS 2040, now adopted and can inform new LTS	X	X	X	X	X	X	X	X
Transport (Scotland) Act 2019, provides new powers and opportunities for Local Authorities around bus services, parking, enforcement, low emission zones, roadworks, smart ticketing and workplace parking licensing	X	X	X	X	X	X	X	X

5.4.3 The TPOs have been assessed to ensure that they are SMART (Specific, Measurable, Attainable, Relevant and Time based). Further details are in Appendix D to the main LTS document

5.5 Outcomes and Lifespan

5.5.1 In light of the Key Drivers, and further details which stemmed from the review of key Policies, Plans and Strategies at National, Regional and Local level,

the following outcomes have been identified for the next LTS. As many of the targets in the policies, plans and strategies went up to 2030, if seems sensible to align the LTS with these. Therefore, rather than lasting for the traditional 5 years, it is proposed to align the LTS with these and ensure it covers the extended time period to 2030.

- 5.5.2 However, given that there are many targets in these key documents that are beyond 2030, it is suggested that these are also clearly stated so that the LTS can demonstrate that it is working towards them and they can be picked up in future LTSs. Therefore, the outcomes have been split into two.
 - Those which should be realised in the lifespan of this new LTS
 - Those which will go beyond it
- 5.5.3 The LTS should achieve the following outcomes, shown in Table 14 below, by 2030

Table 14 – Outcomes for lifespan of next LTS

Outcomes up to 2030		
1. Reduction in proportion of journeys by car drivers in Aberdeen to less than 50% by 2030	8. Improved journey time reliability for all modes in Aberdeen	
2. A reduction in car km travelled in Aberdeen by 20% compared with 2019 baseline	9. Improved mental and physical health of the residents of Aberdeen and improved access to healthcare	
3. Reduce PM10s and NOx to enable the removal of Air Quality Management Areas in Aberdeen	10. Improved accessibility to transport in Aberdeen for all	
4. A 75% reduction in greenhouse gases from transport in Aberdeen compared with 1990/5 baseline	11. Improved interchange opportunities between modes in Aberdeen	
5. 20% of the total cars and vans in Aberdeen City being "zero emission"	12. Improved information about the Aberdeen transport network being available to users and planners	
6. 50% reduction in adults killed and seriously injured and 60% reduction in children killed or seriously injured using the transport network	13. A transport network which is able to benefit from improvements in technology for Aberdeen	
7. A more resilient transport network for Aberdeen	14. A transport network which is well maintained for Aberdeen	

5.5.4 These should contribute towards the following longer-term outcomes, shown in Table 15, by 2045 (Beyond the life of this LTS)

Table 15 - Longer-term outcomes

Outcomes beyond 2030		
A. More journeys made by active travel and public transport together than by	I. Zero fatalities on the Aberdeen road network and an even greater feeling of	
car in Aberdeen B. A reduction in car km travelled in	safety for users of the transport network J. Improvements in technology making	
Aberdeen beyond 20% compared with a 2019 baseline	the Aberdeen transport system more efficient and user friendly	
C Air quality that is cleaner than WHO standards for emissions from transport in Aberdeen	K. Further improved journey time reliability for all modes in Aberdeen	
D. Work with partners to deliver a just transition to net zero and plan to make Aberdeen a net-zero city by no later than 2045, and earlier if that is possible	L. Further improved interchange opportunities between modes in Aberdeen	
E. All new cars, buses and vans being zero emission at tailpipe in Aberdeen	M. Further improved mental and physical health of the residents of Aberdeen and further improved access to healthcare	
F. All users able to access the transport network and with minimal disruption	N. Further improved information about the Aberdeen transport network being available to users and planners	
G. People able to access key facilities in Aberdeen from their home by sustainable and active travel in a total journey time of 20 minutes	O. Further funding and rollout of maintenance across the transport network	
H. A traffic reduction exceeding 20% in Aberdeen city centre	P. A transport network which is resilient and can cope with external disruptors	

5.5.5 Further details of the outcomes and how to measure them can be found in Appendix B to the main LTS document

5.6 Outputs

5.6.1 The outcomes listed above would be achieved by focusing on the following outputs outlined in Table 16

Table 16 - Outputs for next LTS

Outputs		
More high quality active travel	More EV charging and Hydrogen	
infrastructure in Aberdeen.	Refuelling Infrastructure and supporting	
	measures in Aberdeen.	
Maintenance of existing facilities	An Aberdeen Parking Framework.	
in Aberdeen.		
Aberdeen Rapid Transit and faster,	Improved sustainable transport links to,	
more frequent and more reliable public	from and within Aberdeen city centre.	
transport options.		

More Car Club cars, more Car Club locations and more people signed up as Car Club members.	Mobility As A Service (MAAS) development in Aberdeen.
Development and delivery of the Aberdeen city centre and Beach masterplan.	An Aberdeen Parking Framework.
More hire bikes, locations and more people signed up as bike hire members. More bike refurbishment schemes.	Behaviour Change schemes and campaigns (Education, Information, Awareness raising) in Aberdeen.
Reallocation of road space in Aberdeen.	Enforcement of the Low Emission Zone (LEZ).
More interchange points between modes of transport.	Climate adaption measures built into new transport Infrastructure.

5.7 Vision

5.7.1 In light of the key drivers, challenges, opportunities and the TPOs, Outcomes and Outputs that the LTS will need to cover, it is proposed to amend the Vision that was set in the 2016 LTS to better reflect the current context. Table 16 below presents the new vision alongside the current one.

Table 17 – Existing vision and next LTS vision

New LTS Vision (2023-2045)	Previous LTS Vision (2016-2021)
"A safe, resilient, high-quality transport	"A sustainable transport system that is
system that is accessible to all, supports	fit for the 21st Century, accessible to all,
a vibrant economy, facilitates healthy	supports a vibrant economy, facilitates
living and minimises the impact on our	healthy living and minimises the impact
environment. Aberdeen's transport	on our environment".
network should encourage people to	
live in, work in and visit our City".	

Section 6 - Next Steps

6.1 Option Appraisal

- 6.1.1 Having established the main issues the key challenges and opportunities along with the drivers, required outcomes and outputs and set TPOs to meet them, the next stage is develop options for approaches that the LTS can take. This option generation stage has seen the following scenarios taken forward for consideration
 - Do Minimum Committed projects only with nothing in addition, routine management and maintenance
 - Active Travel Max Do minimum plus extra prioritised investment in the planning, implementation and promotion of walking, wheeling and cycling, infrastructure and supporting measures

- Public Transport Max Do minimum plus extra prioritised investment in the planning, implementation and promotion of bus and rail infrastructure and supporting measures
- Low carbon fuels max Do minimum plus extra investment in the planning, implementation and promotion of low carbon refuelling infrastructure – lncluding EV and hydrogen – and supporting measures
- Active, sustainable and low carbon transport system (positive encouragement/ do medium) - An integrated option. Do minimum plus continuing to improve walking, wheeling. cycling and public transport infrastructure across the city, further developing plans for Aberdeen Rapid Transit and a Smart Transport App, further rollout of EV charging and hydrogen refuelling infrastructure and further encouragement of car club expansion. Supported by parking and traffic management approaches to demand management and all backed up by comprehensive awareness raising campaigns
- Active, sustainable and low carbon transport system (Rebuilding the network/Do maximum). An integrated option. Do minimum plus large-scale investment and engineering works to prioritise segregated cycle lanes and bus lanes on all major corridors on approach to the city centre and road space prioritised to active and sustainable modes throughout the city centre with motorised traffic restricted where space constraints exist. Will see delivery of Aberdeen Rapid Transit, evolution of Mobility as a Service and large-scale rollout of electric vehicle charge points, hydrogen refuelling infrastructure and car club vehicles across the city. All supported by major demand management measures parking restrictions, increased parking tariffs and banning of certain vehicle types to further encourage use of sustainable transport. All backed up by comprehensive awareness raising and educational campaigns.
- 6.1.2 These six options will be taken forward to the Option appraisal stage where they will be appraised against the TPOs and the STAG criteria shown in Table 18. More details can be found in Appendix B to the main LTS Document

Table 18 – TPOs and STAG Criteria for Option Appraisal

Transport Planning Objectives (TPOs)	Scottish Transport Appraisal Guidance (STAG) Criteria
TPO1 – Climate and Environment - Reduce the negative impact of transport on the climate and the environment in Aberdeen	S1. Environment
TPO2 – Health – Improve transport opportunities in Aberdeen that help enable and promote healthy lives and give access to healthcare	S2. Climate Change
TPO3 - Safety – Improve the safety of the Aberdeen transport network and reduce safety issues for users.	S3. Health, Safety and Wellbeing
TPO4 - Economy - Ensure more efficient movement of people and goods across, into and from both Aberdeen city and the whole region.	S4. Economy
TPO5 - Accessibility/ inclusivity/ user-friendly – Improve the user-friendliness of the Aberdeen transport network, making it more accessible and inclusive	S5. Equality and Accessibility

TPO6 - Resilience - Ensure the Aberdeen transport network is more resilient and can react to unplanned circumstances and extreme weather	S6. Feasibility
TPO7 – Technology – Ensure Aberdeen has a transport network that can better adapt to changes in technology and capitalises on existing technological opportunities.	S7. Affordability
TP08 – Modal shift – Reduce the need to travel and	S8. Likely public
reduce dependency on the private car in Aberdeen	acceptability

Appendices

Appendix 1 – Reviewing of actions from the previous LTS (2016-2021). (This will be available online).

Appendix 2 - Further consultation details. (This will be available online).

Appendix 3 – Review of the relevant policies, plans, strategies and projects at National, Regional and Local level to establish what had changed since the previous LTS. (This will be available online).

Appendix 4 – Further details of the monitoring of LTS Outcomes and Indicators for the 2016-2021 LTS. (This will be available online).